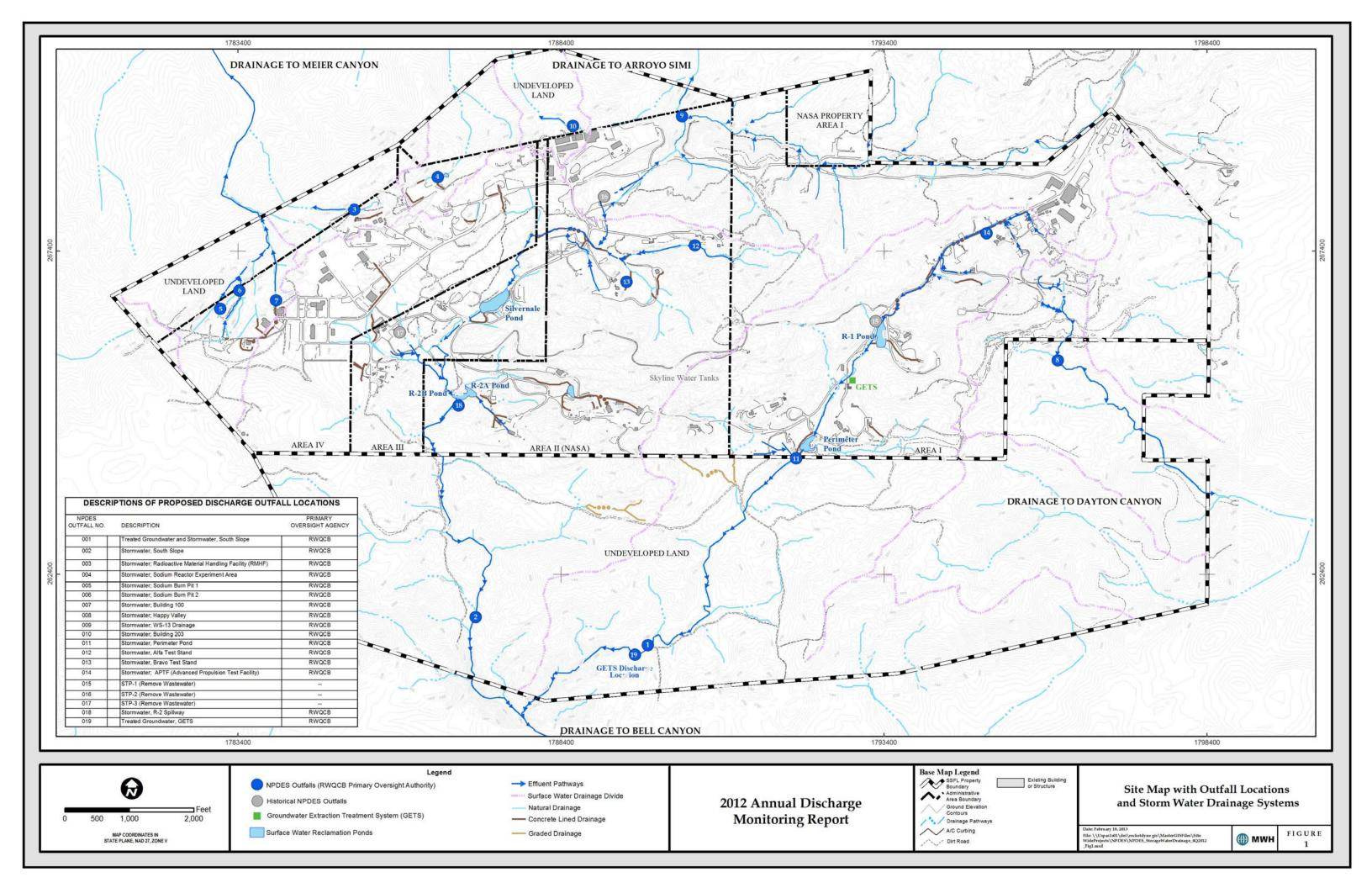
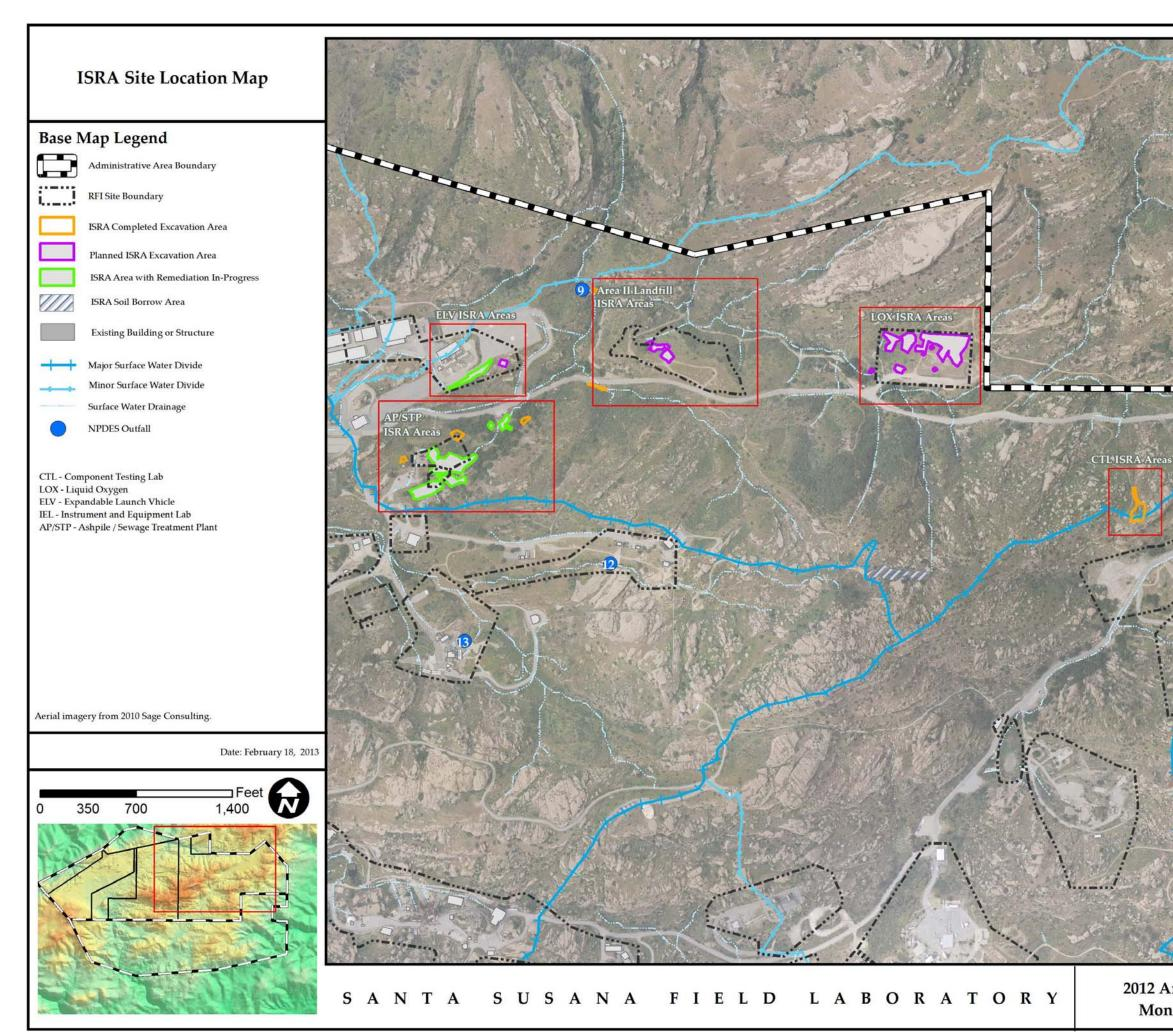
STORMWATER DRAINAGE SYSTEM AND OUTFALL LOCATIONS



ISRA SITE LOCATION FIGURE



Printing Date: February 18, 2013 Path: \\Uspas1s01\dei\rocketdyne gis\MasterGISFiles\SiteWideProjects\DMRSubmittalOct2012\DMR_OF8_9.mxd

2012 Annual Discharge Monitoring Report

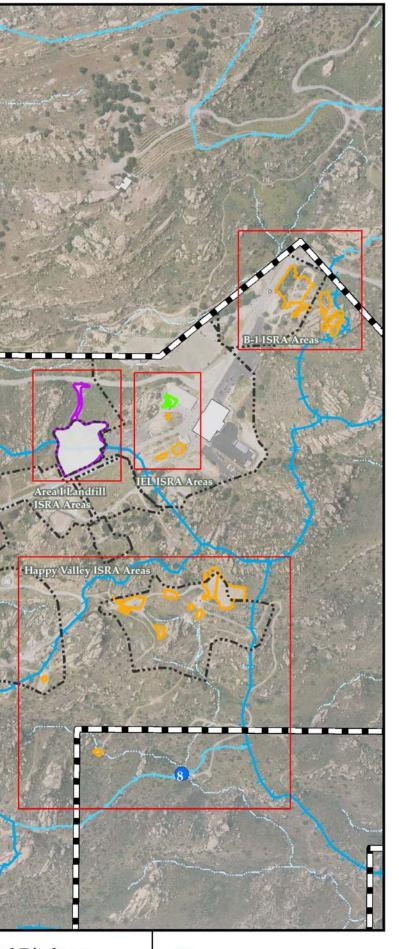
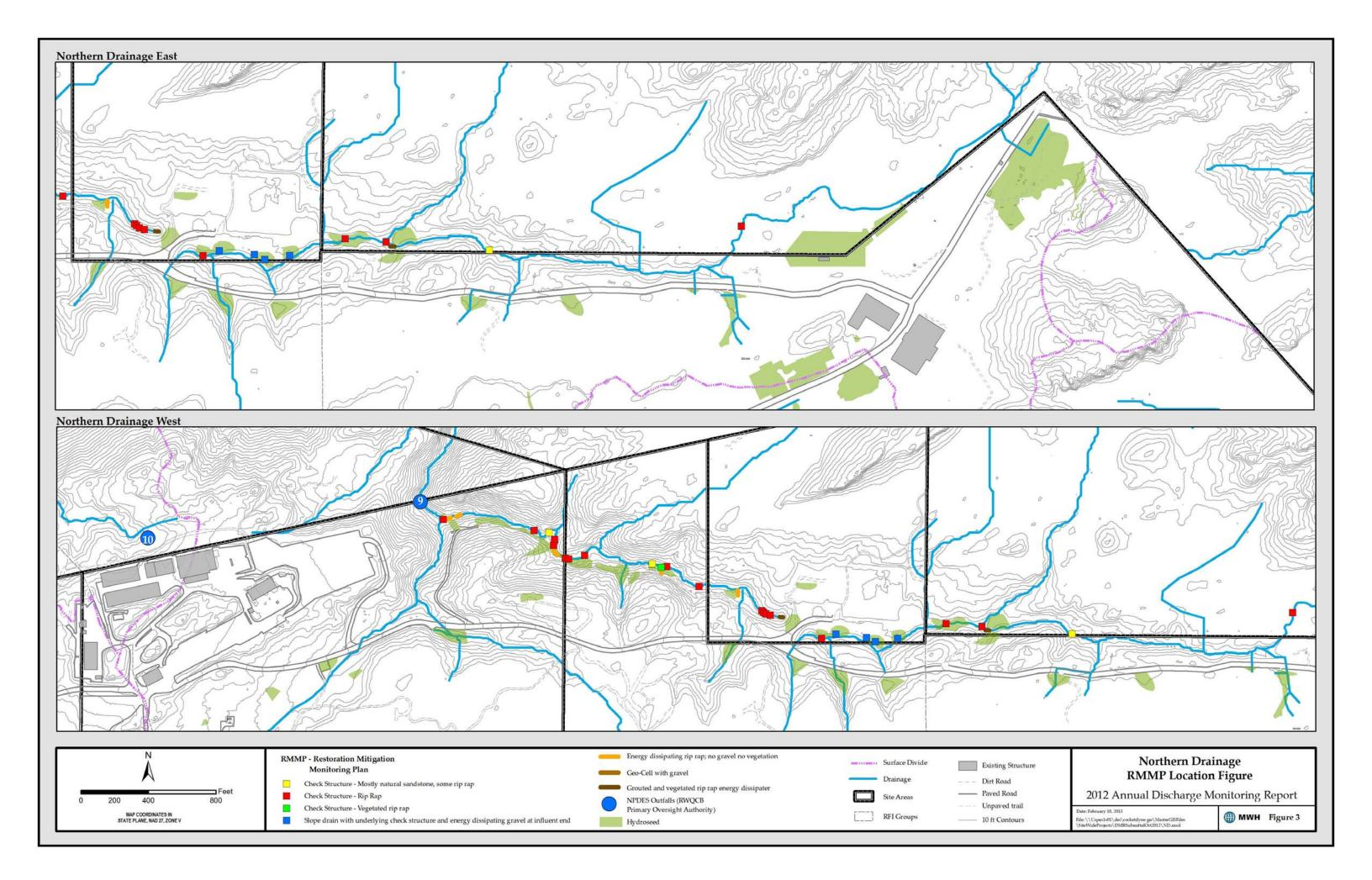




FIGURE 2

RMMP LOCATION FIGURE



BMP CONSTRUCTION PROJECT AREA LOCATIONS

