

SAGE CONSULTANTS INC. JO: 494-V-1989		BOEING SSFL ISRA B1-2, AREA I WELLS 5800 WOOLSEY CANYON ROAD, CANOGA PARK, CA					SHEET _1_ of1 Date: 12/09/201	
Point ID	North Latitude *	West Longitude *	NAVD 88***	Northing**	Easting**	Surface Casing****	Well Head****	Ground****
5	34-13-52.96029	118-42-40.25009	1813.81	266917.4900	1785312.1200		ВМ	1811.13
RS-32	34-14-16.24314	118-40-22.14082	1912.29	269191.3460	1796923.5331	1910.02	1909.65	1908.54
RD-53	34-14-16.35484	118-40-22.41200	1911.46	269202.7891	1796900.8423	1909.82	1908.82	1908.82
RS-31	34-14-16.28280	118-40-22.71269	1912.29	269205.8851	1796875.6183	1909.92	1909.65	1908.51
RS-30	34-14-16.59015	118-40-23.06922	1912.18	269226.9444	1796845.8256	1909.75	1909.54	1907.31
?	34-14-16.74106	118-40-22.67348	1909.15	269241.9771	1796879.1521	1907.24	1906.51	1907.23
PZ- 118	34-14-18.20730	118-40-21.37878	1910.51	269389.4660	1796988.8398	1908.19	1907.87	1905.62
RD-84	34-14-18.14251	118-40-21.59361	1910.47	269393.1458	1796970.8277	1908.41	1907.83	1905.37
1								



NOTES

BENCH MARK:

ELEV 1811.13

FOUND BRASS DISK STAMPED "N 22688.45 E 12152.65 ELEV 1813.75 LS 2957"SET IN TOP WEST EDGE OF ROCK OUTCROPPING LOCATED IN VACANT FIELD NORTH OF ASPHALT DRIVE NORTH OF BUILDING 110.

COORDINATES DERIVED FROM BOEING 1992 TOPOGRAPHIC MAP (NAD27 NAVD29 FEET): N 266917.4900 E 1785312.1200

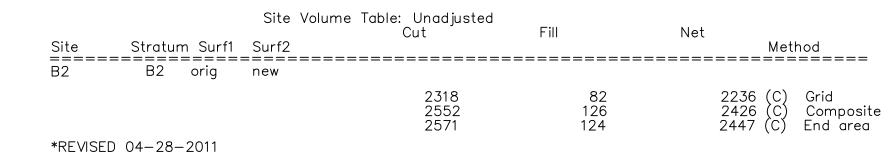
PURPOSE: THE PURPOSE OF THIS DRAWING IS TO CALCULATE THE VOLUME OF ISRA SOIL REMOVED AS OF JANUARY

NOTES: 1: POST EXCAVATION SURFACE SURVEYED JANUARY 11, 2011.

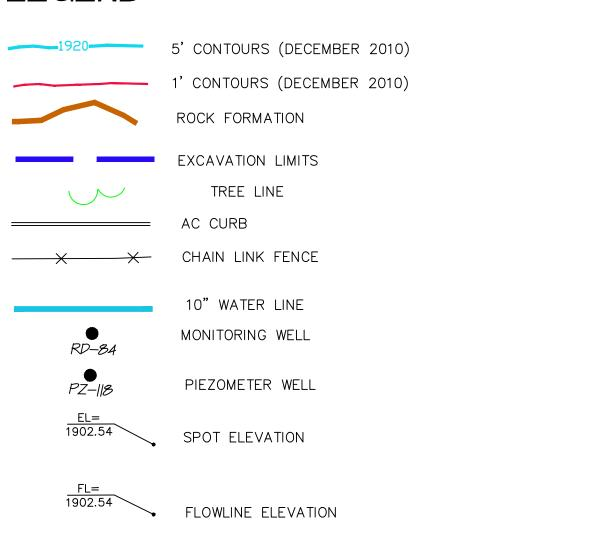
2: VOLUMES CALCULATED USING AUTODESK LAND DESKTOP SOFTWARE.

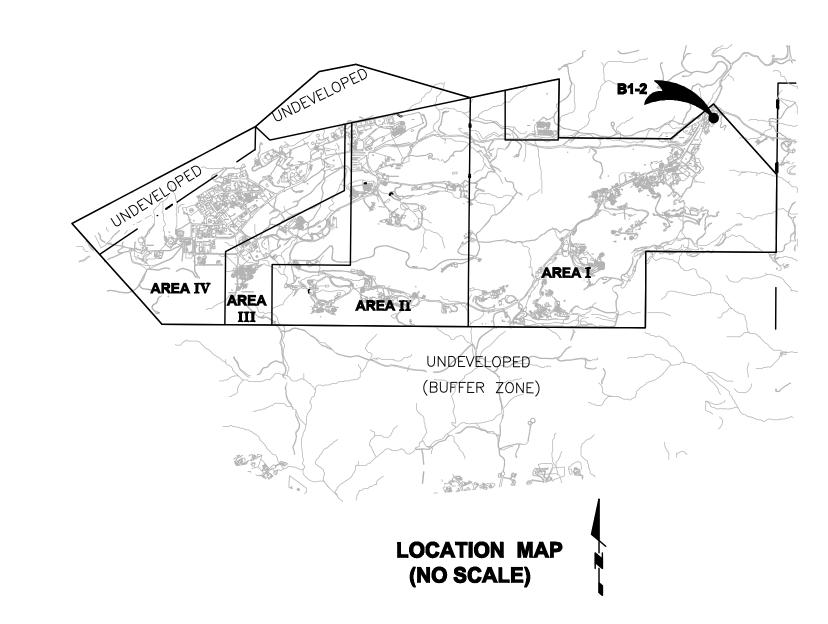
3. MONITORING WELL DATA RE-SURVEYED DECEMBER 10, 2010.

SITE VOLUMES (Cubic Yards)*



LEGEND





REVISED: 04-48-2011 (REMOVED CONTOURS IN TREE COVER UNDER B1-2 AREA, UPDATED BOUNDARY AND **VOLUME CALCULATIONS)**



BOEING SSFL ISRA AREA B1-2 POST EXCAVATION EXHIBIT WAS 4506

SHEET

of 1

5800 WOOLSEY CANYON ROAD CANOGA PARK, CA 91304-1148

STATE OF CALIFORNIA DWG NAME: AREA-B1-2_POSTEX COUNTY OF VENTURA DATE: 1-23-2011

B1-2 Post-Restoration Topographic Survey

 ${\it In Progress-To Be\ Provided\ as\ an\ Addendum\ When\ Complete}$

